

TROPICAL STORM ZETA BRIEFING

II:00 AM CT

Monday, October 26, 2020

Prepared by: WFO Mobile/Pensacola

Key Points/Changes

Tropical Storm Zeta

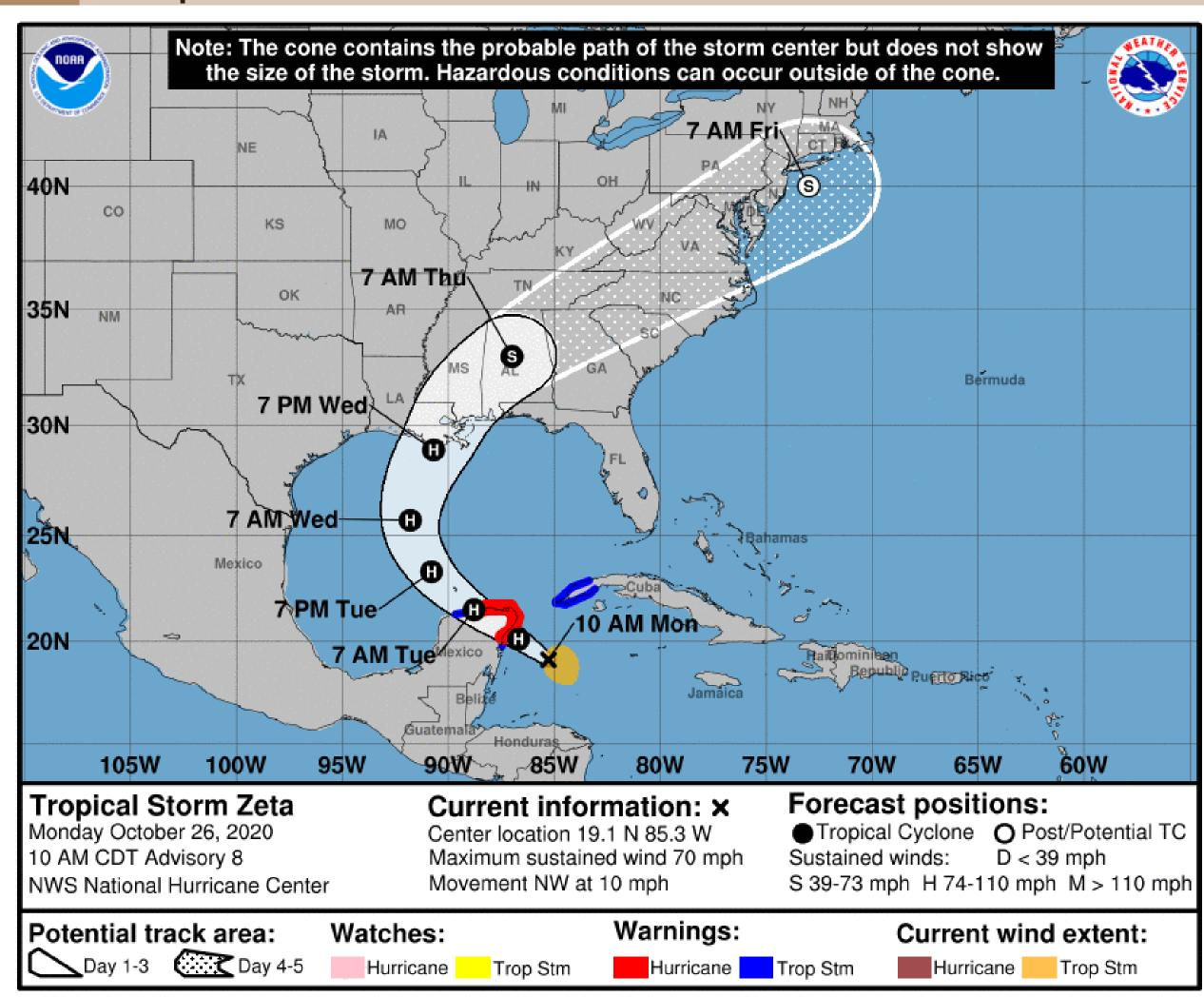


- The timing for landfall has been delayed just a little compared to yesterday. Watches are expected to be issued for a portion of the area with the 4pm advisory.
- There has been little change in the track and intensity forecast. Zeta will likely either be a strong tropical storm or minimal hurricane upon approach of the Louisiana coast, weakening some as it moves northeast toward our region.
- · Regardless of any weakening, impacts will likely occur along and well to the east of landfall
 - The bulk of the impacts are expected Wednesday afternoon and Wednesday night. Rain could begin as early as Wednesday morning.
 - Local threat of dangerous surf, storm surge, strong winds, heavy rain, and a few tornadoes
 - Given the fast movement of the storm, tropical storm conditions could spread well inland.

Situation Overview

Tropical Storm Zeta





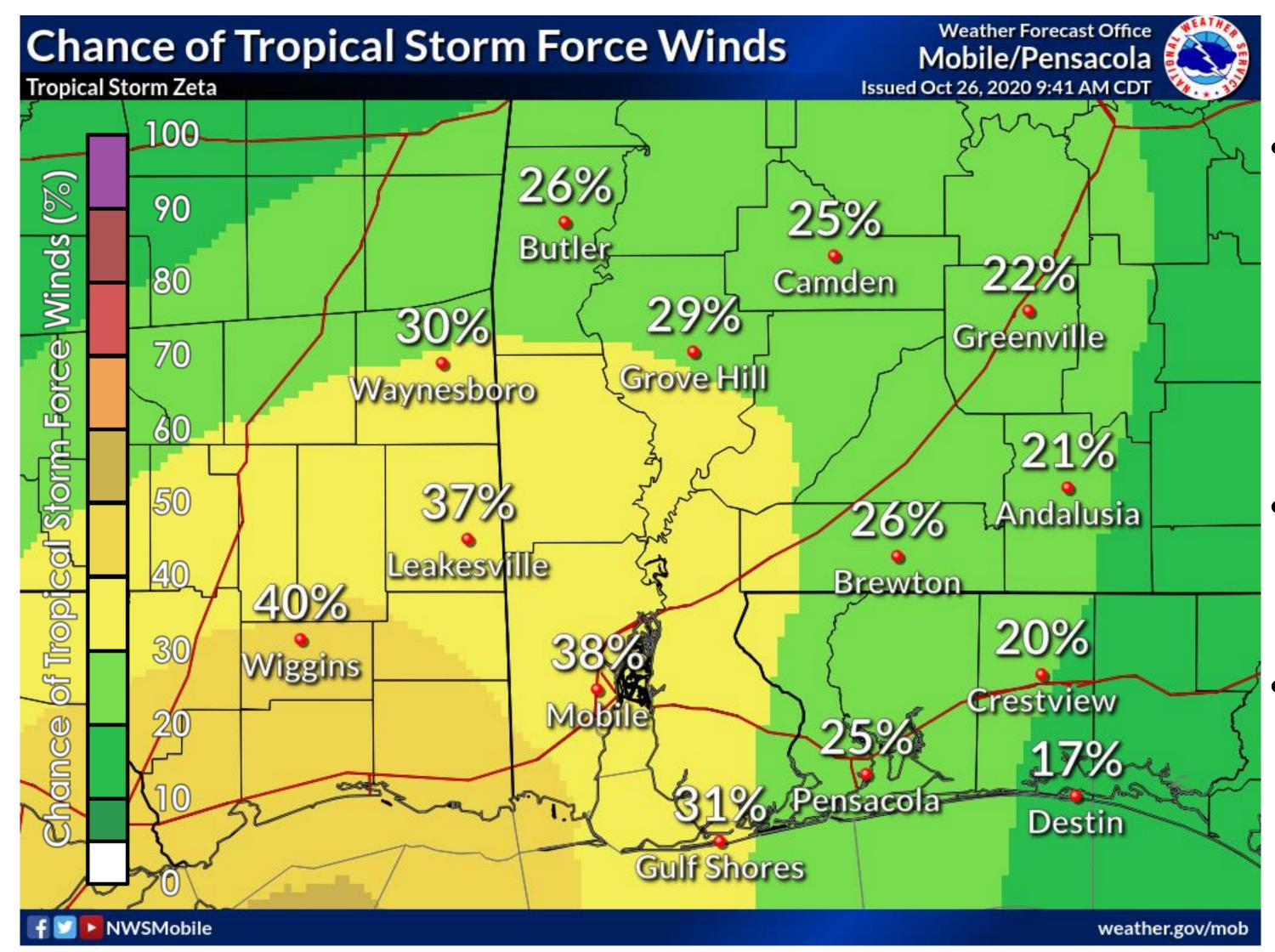
NOTE: Do NOT focus on the exact track. Impacts can occur well outside the area enclosed by the cone.

- Tropical Storm Zeta is forecast to be a hurricane in the southern and central Gulf of Mexico.
- Zeta will speed up as it curves north and northeast over the Gulf and is forecast to make landfall on Wednesday evening. Zeta could weaken slightly before landfall and is most likely to impact parts of our local area as a strong tropical storm.
- Don't focus on the specific intensity. There is not much difference between a strong tropical storm and minimal hurricane. Also remember, that impacts will likely occur well to the east of the center.
- Specific impacts depend on the eventual strength & track; however, we expect the threat of dangerous surf, strong winds, coastal flooding, heavy rainfall, and a few tornadoes. Most of the impacts will occur Wednesday afternoon and Wednesday night.
- HIGH risk of rip currents Tuesday through Thursday

TS Wind Speed Probabilities

Tropical Storm Zeta



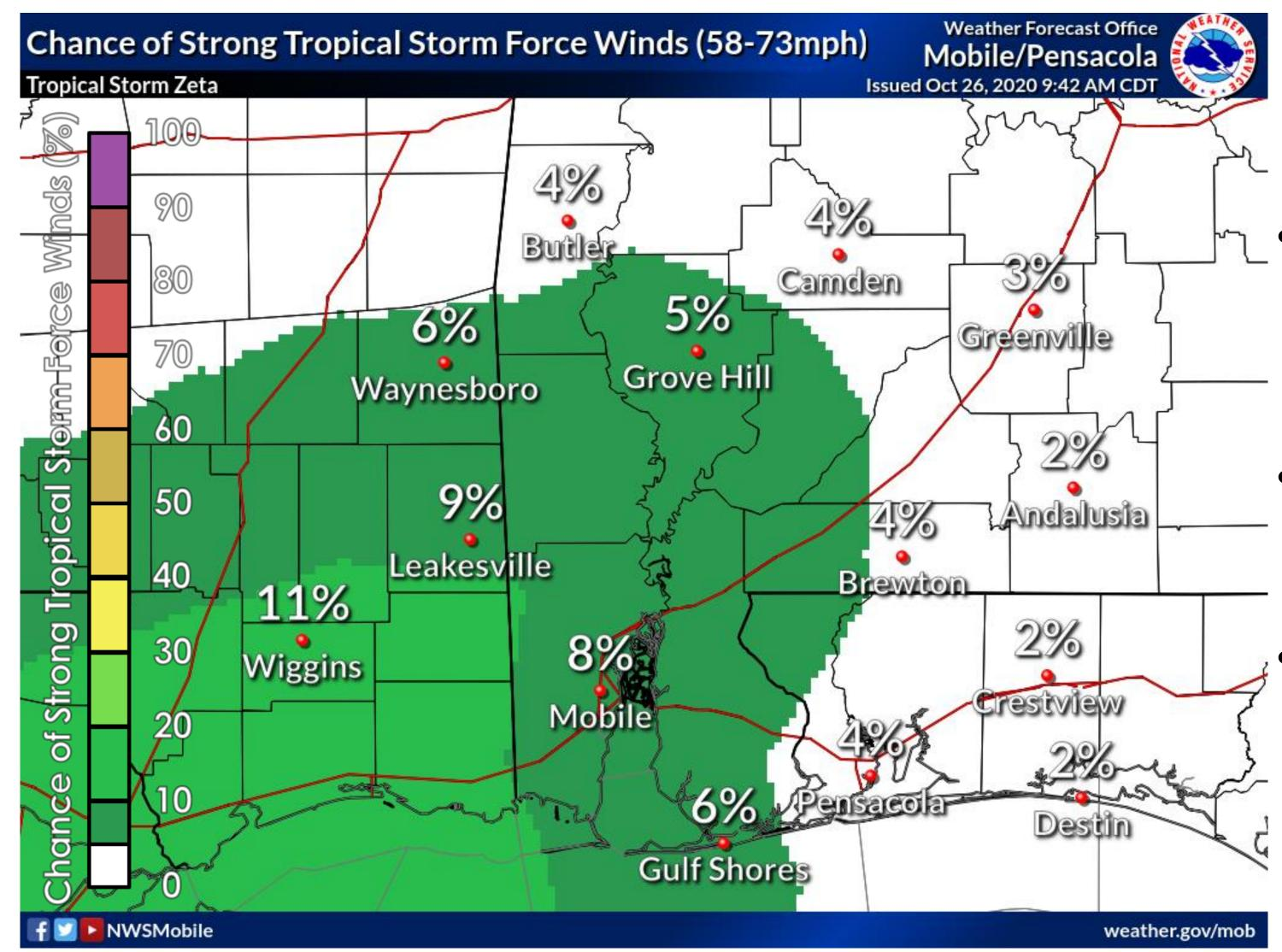


- There is a 3 to 4 in 10 chance of tropical storm force winds across much of the region, with the highest potential over portions of southeast MS and southwest AL.
- There is a 2 in 10 chance over far eastern portions of the area.
- Probabilities have remained nearly steady for most of the area, except for a slight decrease across far eastern areas.

Strong TS Wind Speed Probabilities

Tropical Storm Zeta



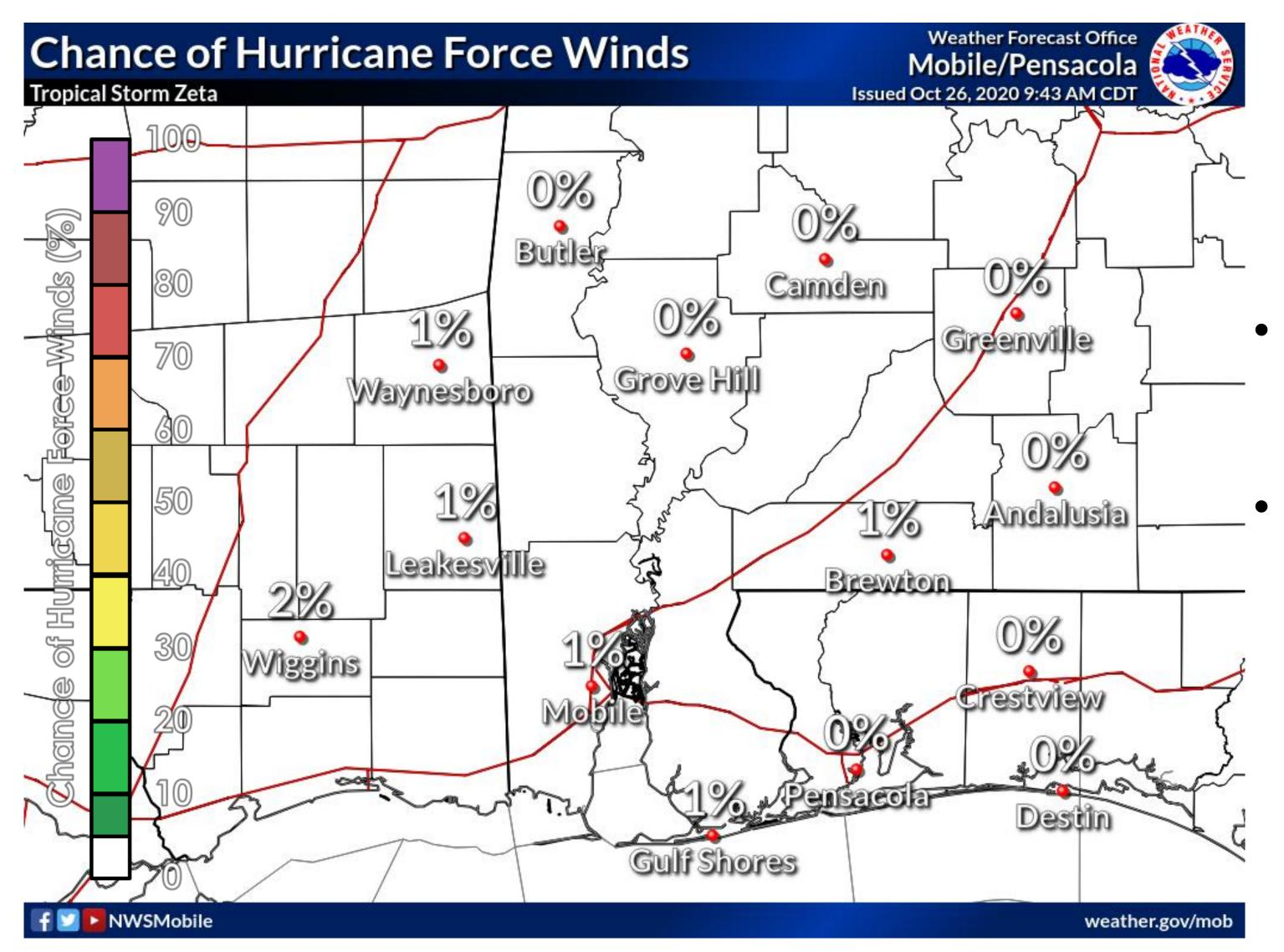


- The chance of strong tropical storm force winds are I in IO over portions of southeast MS and southwest AL
- Less than 10% chance across the rest of the area
- Probabilities changed very little since the last advisory

Hurricane Wind Speed Probabilities

Tropical Storm Zeta





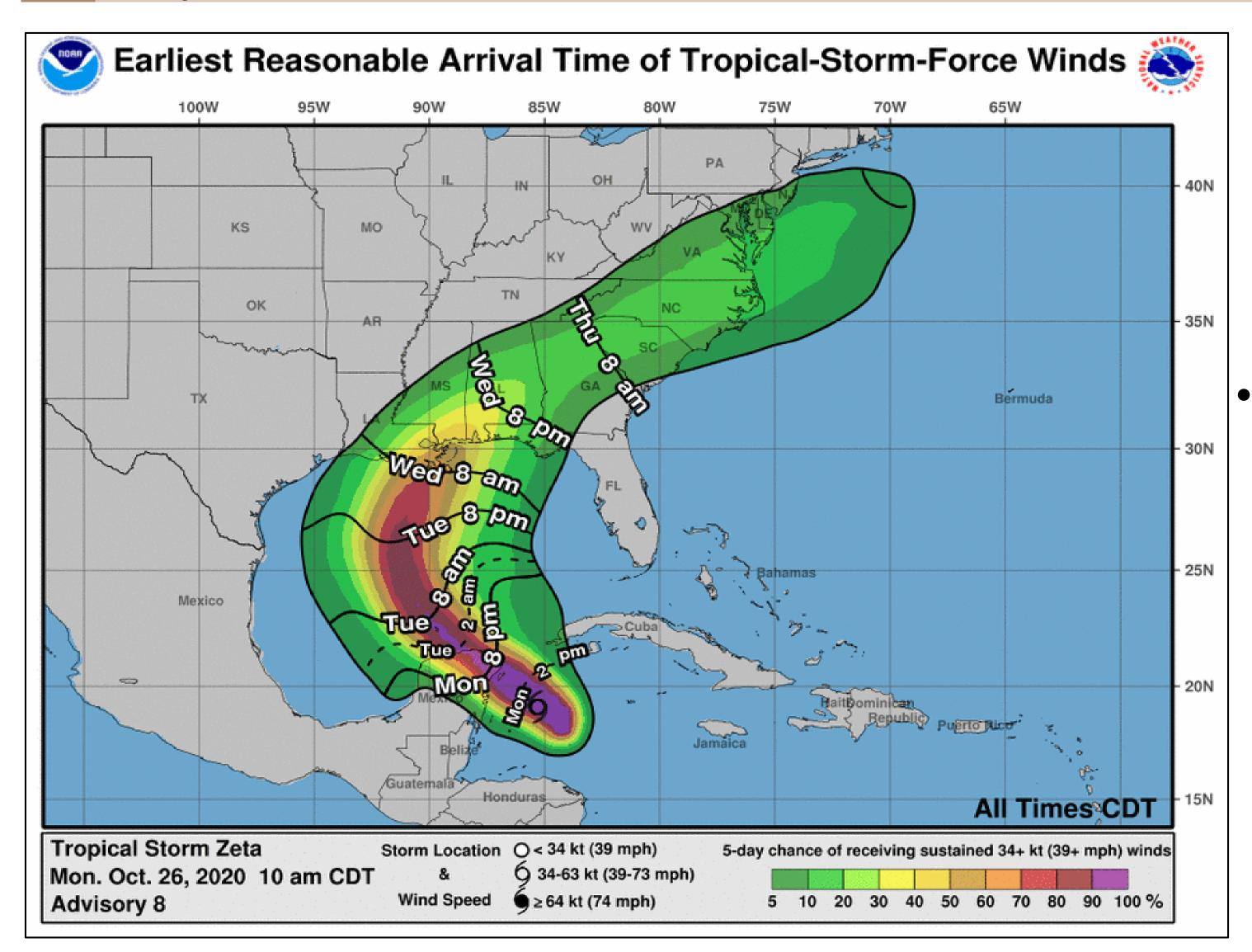
There is still less than a 5% chance of hurricane force winds

These probabilities have remained steady since the last advisory

Earliest Reasonable Time of Arrival

Tropical Storm Zeta



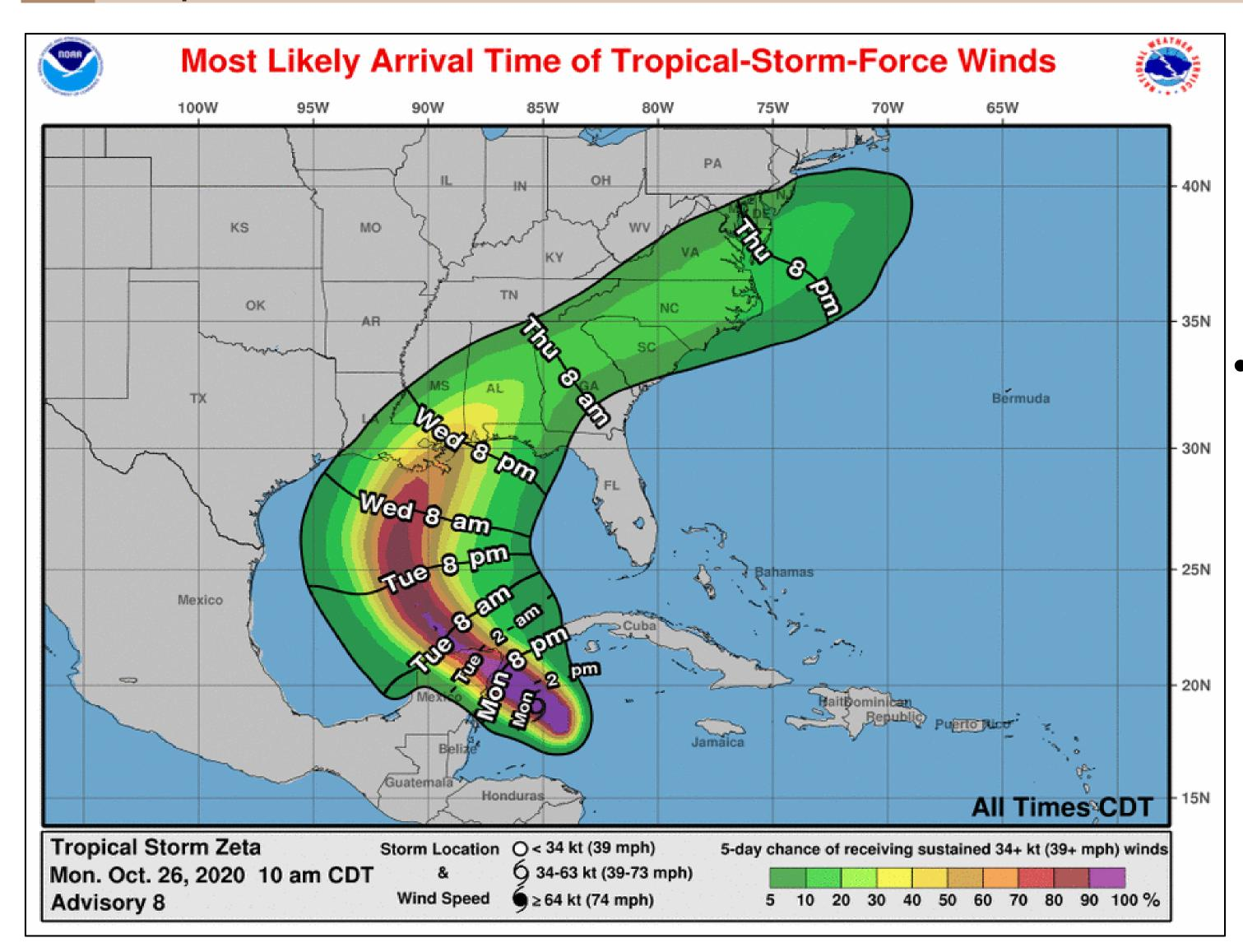


- The earliest reasonable time of arrival of Tropical Storm Force Winds is...
 - Coast: Wednesday afternoon
 - Inland: Wednesday evening

Most Likely Time of Arrival

Tropical Storm Zeta





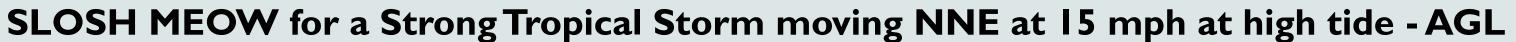
- The most likely time of arrival of Tropical Storm Force Winds is:
 - Coast: Wednesday evening
 - Inland: late Wednesday night

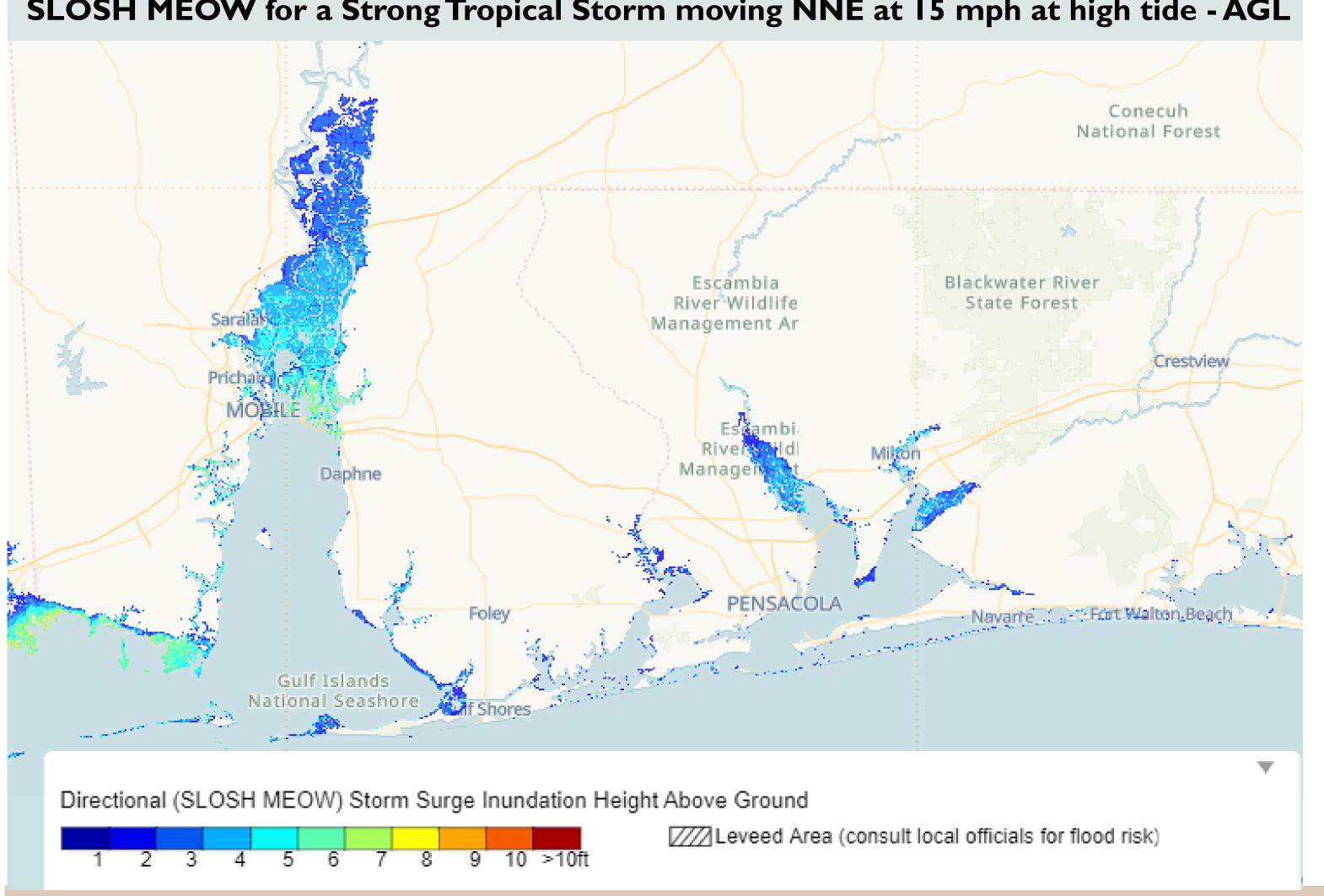
Potential Storm Surge

Tropical Storm Zeta



This is not a storm specific forecast and is for informational purposes



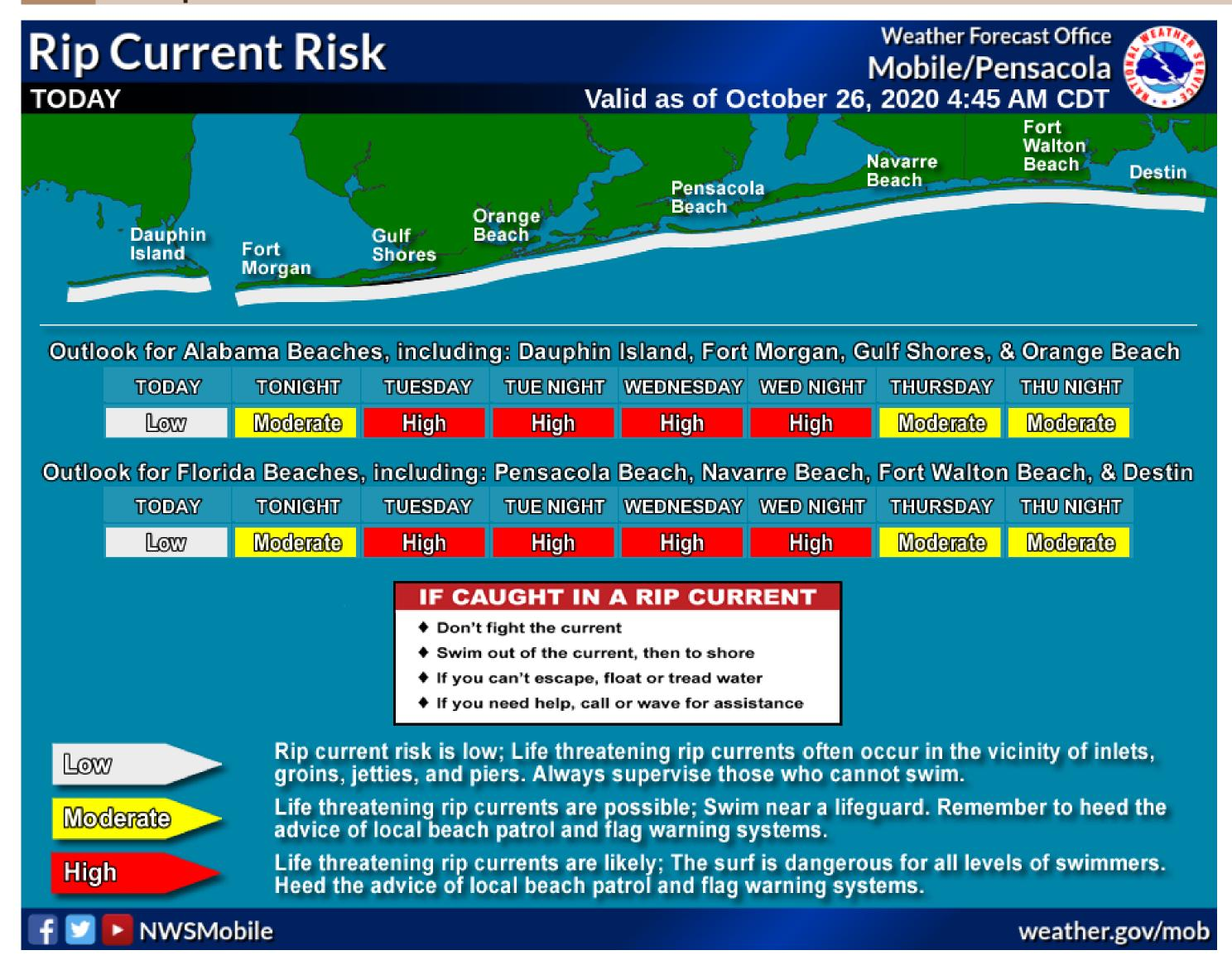


- This map is a *reasonable worst case scenario* for a strong tropical storm moving NNE at 15mph and is NOT a storm specific forecast
- Areas of greatest risk:
 - Low lying, typical flood prone areas are of the most concern in this scenario
- Timing:
 - Surge may begin as early as Wednesday afternoon.
 - Greatest surge potential is Wednesday night into early Thursday morning

Dangerous Surf

Tropical Storm Zeta



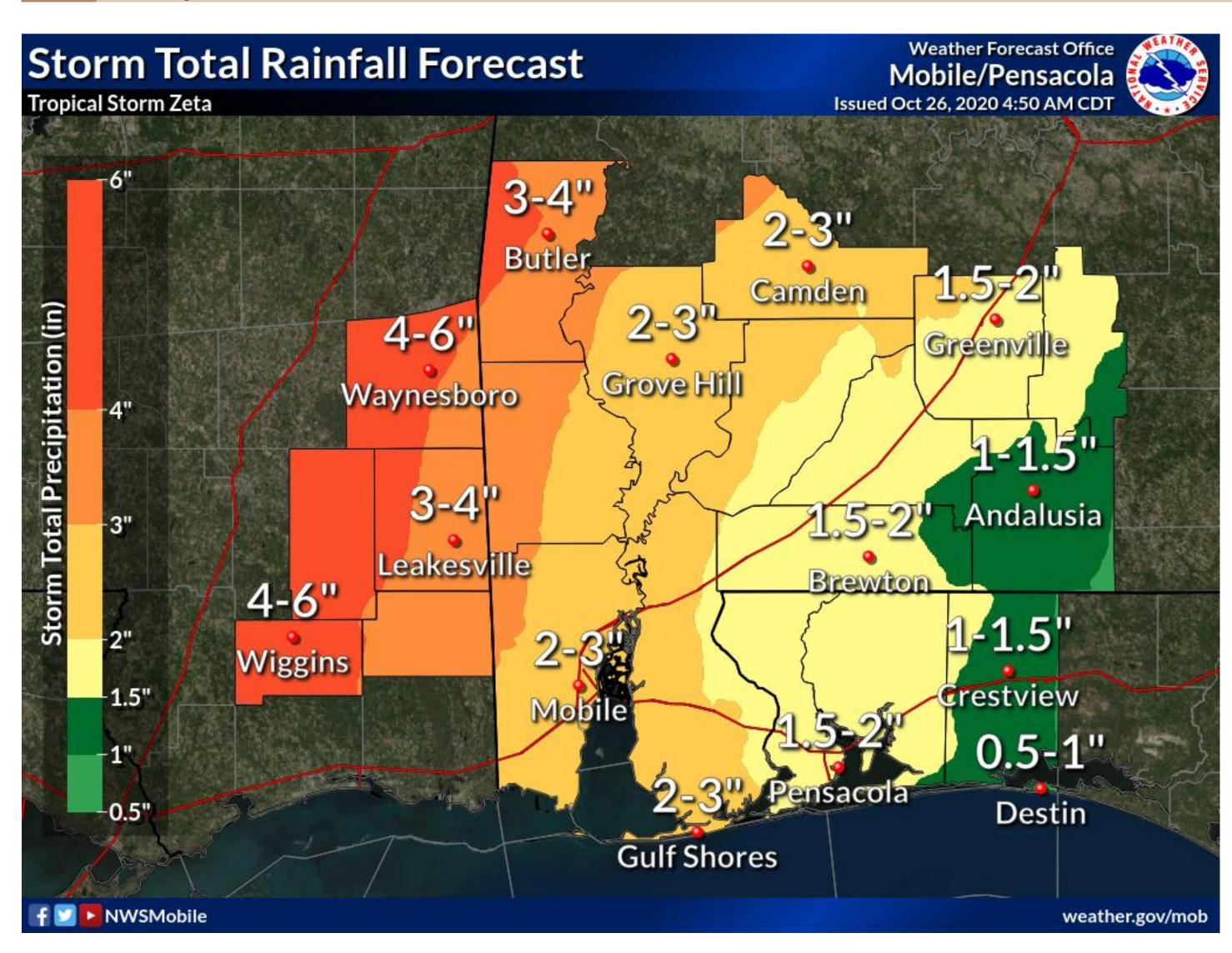


- Surf heights quickly build to 4-6 feet
 Tuesday night, increasing to 8-12 feet
 Wednesday afternoon into Wednesday
 night
- Surf heights start to decrease on Thursday
- HIGH risk for rip currents Tuesday through at least Thursday

Forecast Storm Total Rainfall

Tropical Storm Zeta



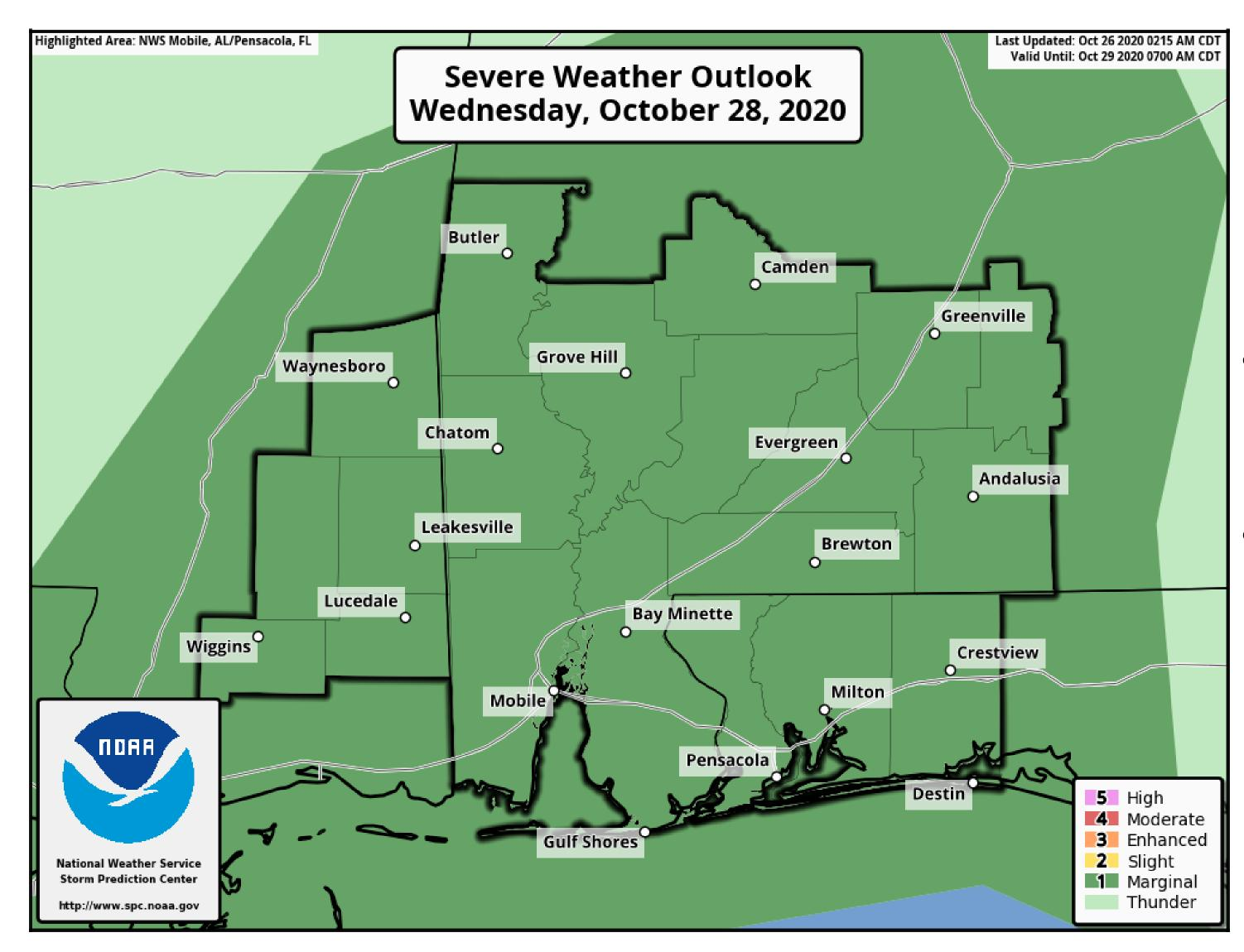


- Storm total rainfall forecast has increased since the last advisory
- Maximum storm total rainfall amounts between 4-6" with localized totals up to 8" will be possible

Tornado Potential

Tropical Storm Zeta





- Isolated tornadoes will be possible
 Wednesday and Wednesday night
- There is a Marginal Risk for Severe Weather across the entire region

Key Take-Aways

Tropical Storm Zeta



- Tropical Storm Zeta is forecast to make landfall along the north central Gulf Coast Wednesday evening.
- Zeta will most likely be a strong tropical storm or minimal hurricane at landfall. [*NOTE* There is not much difference between a strong tropical storm and a minimal hurricane]
- Impacts will likely occur along and well to the east of landfall
 - Impacts expected to begin as early as Wednesday morning and last through Thursday morning (with the bulk of the impacts Wednesday afternoon and Wednesday night)
 - Local threat of dangerous surf, storm surge, strong winds, heavy rain, and a few tornadoes

• Based on the latest timing and track - WATCHES are expected across portions of the northern Gulf Coast this afternoon.